


COAL CREEK PARKWAY & SE 69TH WAY | NEWCASTLE, WA 98059







# PROPERTY HIGHLIGHTS

- Affluent, busy grocery anchored center in Newcastle, WA
- Anchors: Safeway and Bartell Drugs
- 21,920 vehicles per day Coal Creek Pkwy
- \$916,594 average home value within 3-mile radius
- \$172,572 average household income within 3-mile radius



#### **Newcastle Rankings**

Niche ranks thousands of places to live based on key statistics from the U.S. Census and and expert insights.

Best Suburbs for Young Professionals in Washington

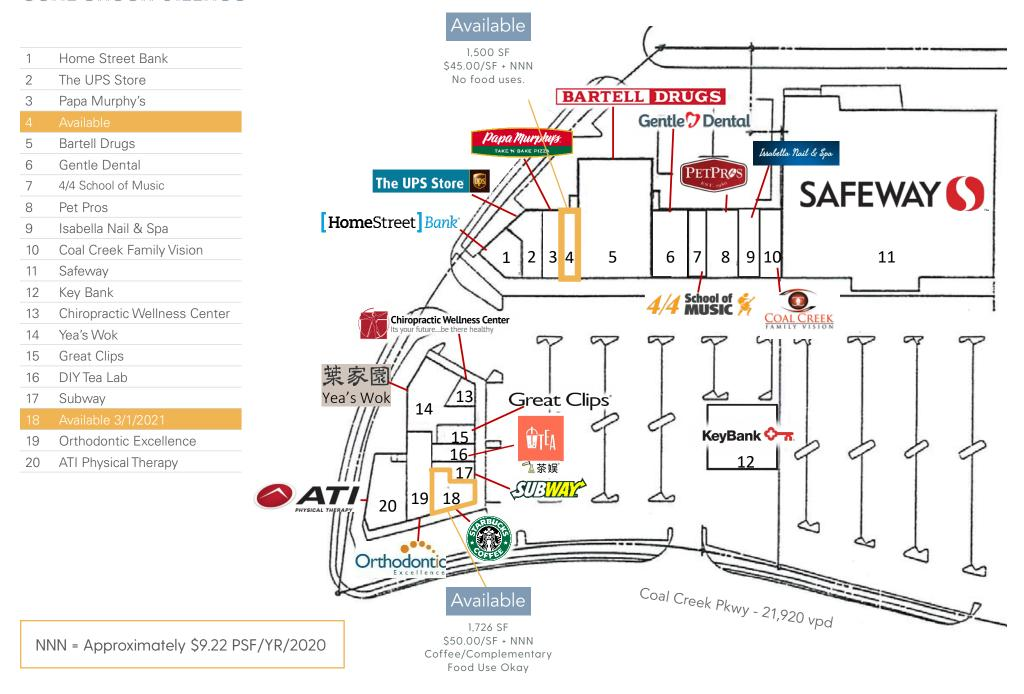
#**8** of 184

Best Suburbs to Live in Washington

#9 of 184

Best Suburbs to Raise a Family in Washington

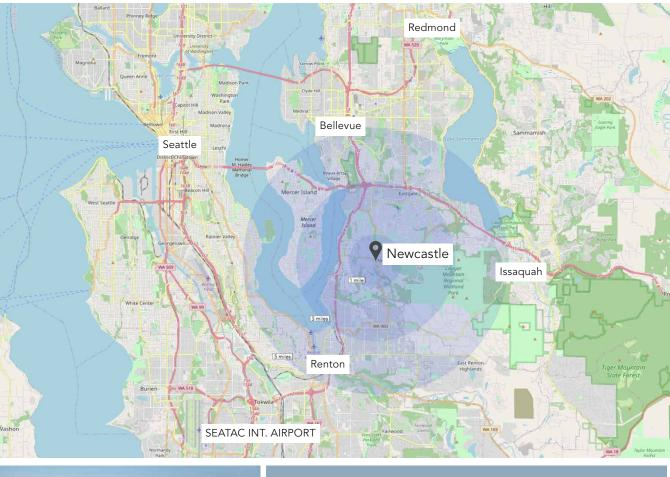
#**10** of 183













### DEMOGRAPHICS

	I MILE	3 MILE	5 MILE
2020 Population	14,204	92,029	241,554
2020 Daytime Population	11,451	80,057	224,009
2020 Avg. Household Income	\$148,789	\$172,572	\$156,520
2020 Avg. Home Value	\$740,780	\$916,594	\$873,019

